
Appendix 2 – Photographs



Cypress Pine in the White Box – Pine – Silver Leaved Ironbark shrubby open forest to the north of the disturbance area.




Vegetation within the road side reserve of Bullala National Park.



1 m² Sample Quadrant



1 m² Sample Quadrant





Dirty Gum Pine Smooth-barked Apple open Forest RCV (237228E, 6745712S)

Dirty Gum Pine Smooth-barked Apple open Forest RCV (237228E, 6745712S)



Dirty Gum Pine Smooth-barked Apple open Forest RCV (237228E, 6745712S)


Dirty Gum Pine Smooth-barked Apple open Forest RCV (237228E, 6745712S)





Open Grazing land

Open Grazing land



























Seven Rows of Solar Panels (237014 E, 6744940 S) on the southern edge of the quarry.